

## **Cambridge International Examinations**

Cambridge International Advanced Subsidiary and Advanced Level

GEOGRAPHY 9696/21

Paper 2 Advanced Physical Options

October/November 2015

**INSERT** 

1 hour 30 minutes

#### **READ THESE INSTRUCTIONS FIRST**

This Insert contains all the Figures and the Photographs referred to in the questions.




This document consists of 5 printed pages and 3 blank pages.



Fig. 1 for Question 2

## A tropical landform in an area of granite



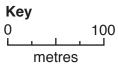
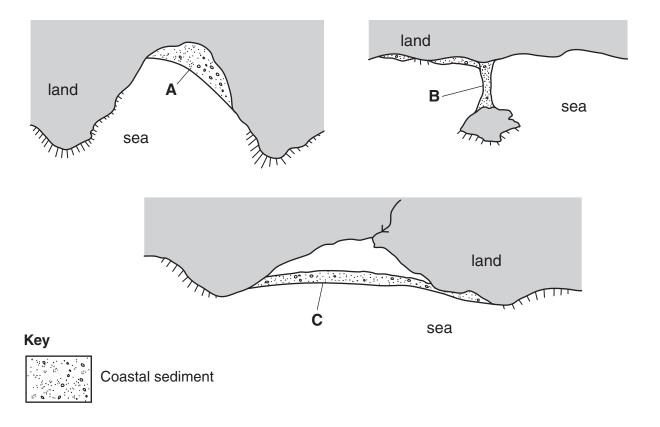




Fig. 2 for Question 4

## Landforms A, B and C developed by wave action and coastal deposition processes



# Photograph A for Question 5 An approaching tornado




Photograph B for Question 5

The hazardous impact of a tornado



# Photograph C for Question 8

## Landforms in a hot arid environment



## **BLANK PAGE**

## **BLANK PAGE**

### **BLANK PAGE**

Permission to reproduce items where third-party owned material protected by copyright is included has been sought and cleared where possible. Every reasonable effort has been made by the publisher (UCLES) to trace copyright holders, but if any items requiring clearance have unwittingly been included, the publisher will be pleased to make amends at the earliest possible opportunity.

To avoid the issue of disclosure of answer-related information to candidates, all copyright acknowledgements are reproduced online in the Cambridge International Examinations Copyright Acknowledgements Booklet. This is produced for each series of examinations and is freely available to download at www.cie.org.uk after the live examination series.

Cambridge International Examinations is part of the Cambridge Assessment Group. Cambridge Assessment is the brand name of University of Cambridge Local Examinations Syndicate (UCLES), which is itself a department of the University of Cambridge.

© UCLES 2015